Land at Old End, Appleby Magna and 40 Measham Road (Ap15/Ap17)



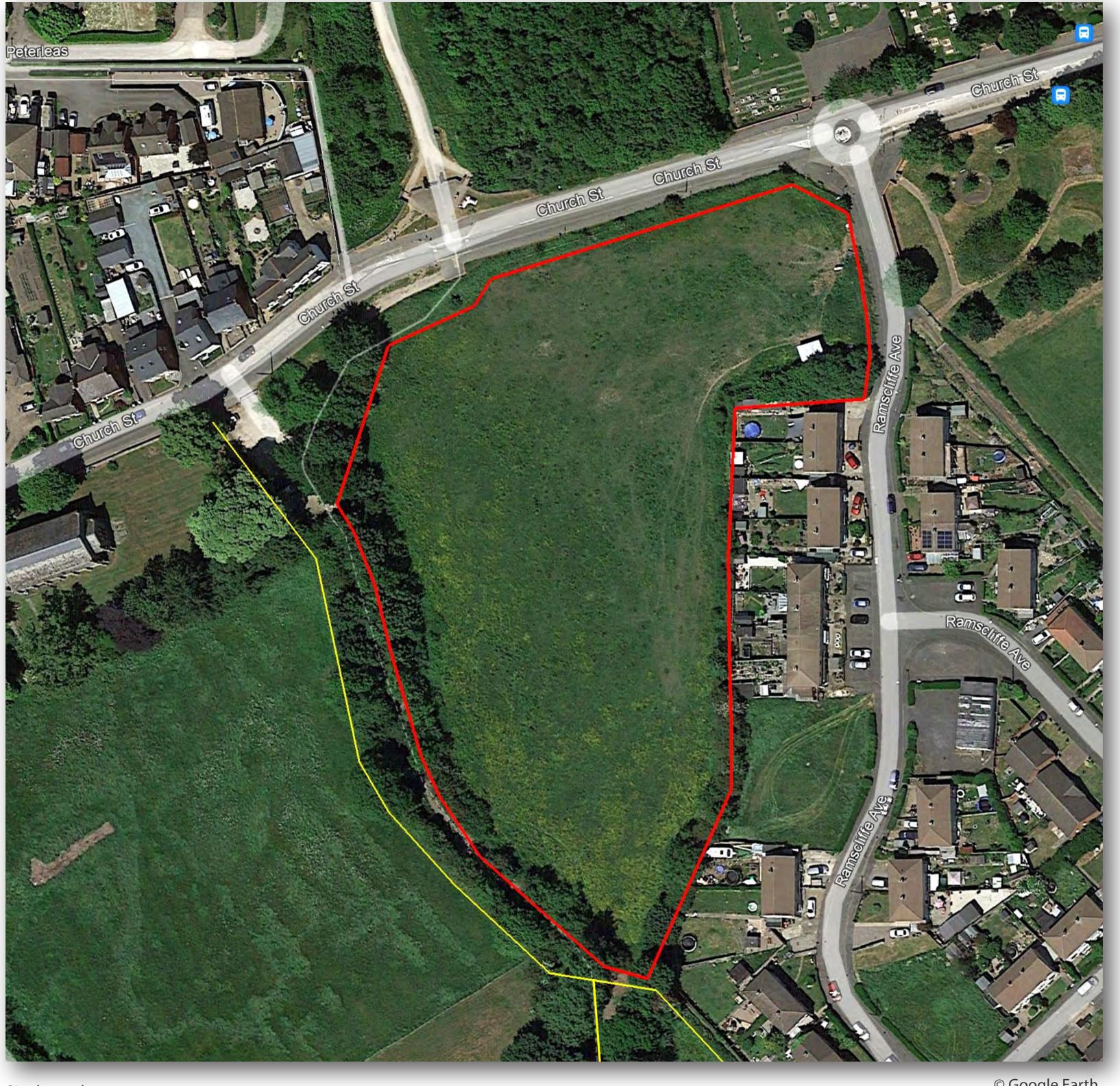
- Approx. 32 homes
- Public open space
- Access from Measham Road
- Retention of existing hedgerows and
- Landscaping on the eastern boundary
- A design and layout that minimises impact on the Conservation Area
- No housing in Flood Zones.

trees





Land off Ramscliff Avenue, Donisthorpe (D8)



Site boundary -

Public footpath

© Google Earth

- Approx. 32 homes
- Public open space
- Access from Ramscliff Avenue
- No vehicular access from Church Street
- Retention of existing hedgerows and trees
- New trees and landscaping in keeping with the National Forest
- Connections to existing public footpaths
- Subject to further reports into land stability and contamination

>





Land adjacent to Sparkenhoe Estate, Heather (H3)



Site boundary

Public footpath —

© Google Earth

- Approx. 32 homes
- Public open space

- Retention of existing hedgerows
- New trees and landscaping in keeping with the National Forest

- Access from Gadsby Road
- Public right of way enhanced and may cross the new access road
- Landscaping buffers on northern and western boundaries.





Land off Ashby Road, Moira (Mo8)



© Google Earth

• Approx. 49 homes

Site boundary -

- Areas of public open space
- Access from Ashby Road
- Retention of existing trees and
- A design and layout which includes frontage development onto Ashby Road
- Evidence that land stability and contamination issues will not prevent

hedgerows

the development of the site.

~

 Additional trees and landscaping in keeping with the National Forest



Land at School Lane, Oakthorpe (Oa5)




- Approx. 47 homes
- Public open space
- Access from neighbouring James Maddison Homes development
- A design and layout which incorporates the routes of existing footpaths
- Retention of existing hedgerows and trees
- New trees and landscaping in keeping with the National Forest
- Landscape buffer on the southern boundary.





Land at Burton Road (Measham Road) Oakthorpe (EMP60)



Site boundary —

© Google Earth

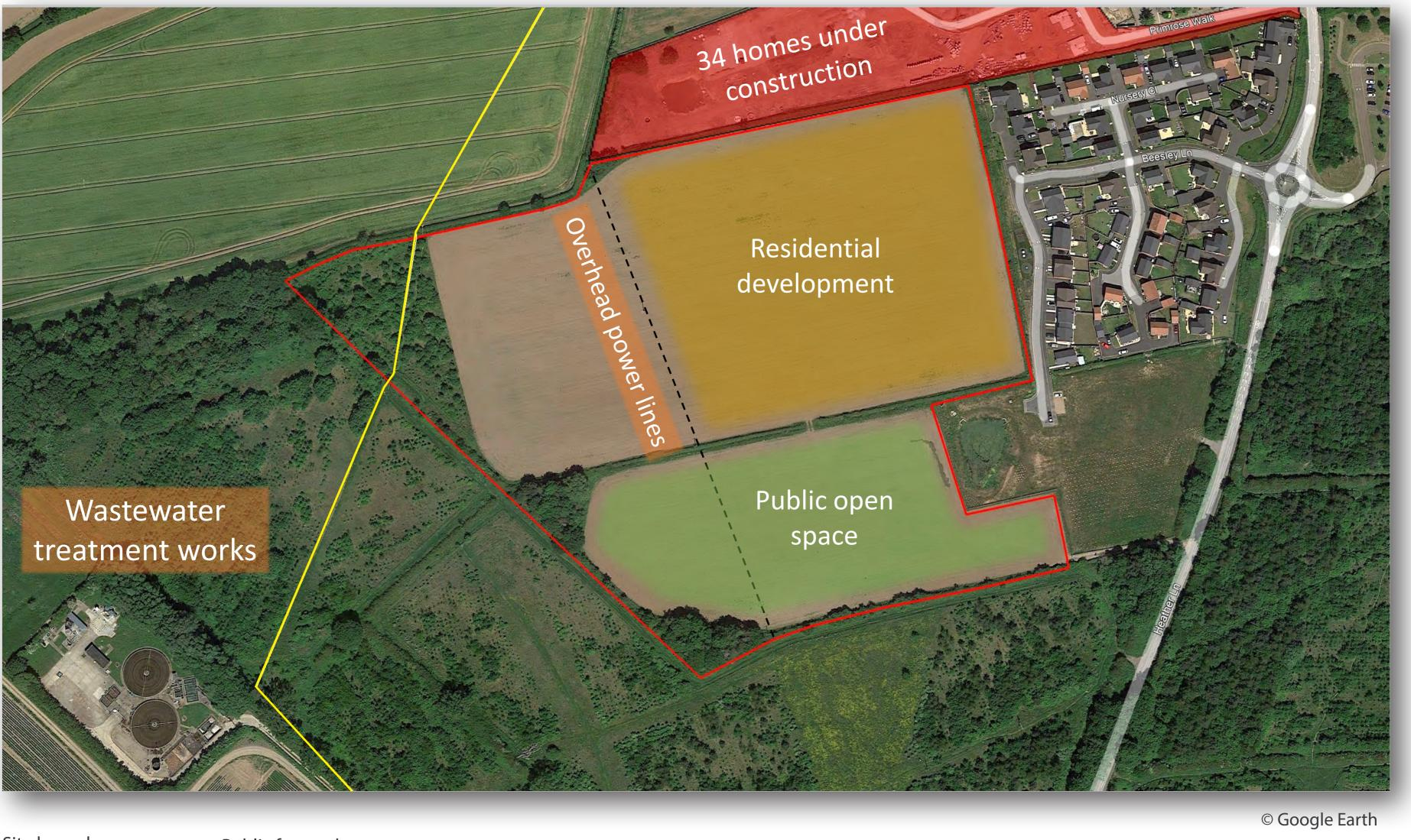
- Approx. 12,000sqm of industry/smaller warehousing
- Includes space for businesses start-ups
- Access onto Measham Road
- Local highway improvements including
- Additional trees and landscaping in keeping with the National Forest
- Design to respect nearby properties.

a pedestrian crossing on Measham Road





Land at Heather Lane, Ravenstone (R12)



Site boundary Public footpath

- Approx. 50 homes
- Public open space
- Access via Beesley Lane
- Homes on the north-eastern part of the site, in keeping with neighbouring development
- Retention of existing trees and hedgerows
- New trees and landscaping in keeping with the National Forest
- Further work on potential impact of odour from nearby treatment works needed.



